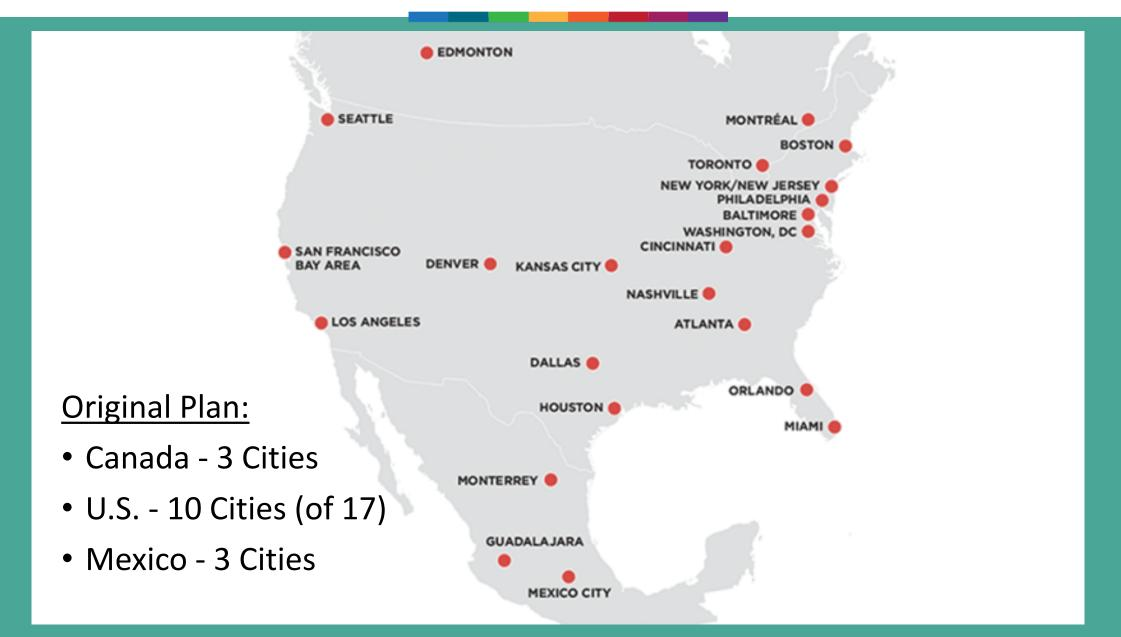






June 2021 June 2022









D4 Transport

	Intercity connectivity (30%) & host city mobility (20%)			International accessibility (50%)	Overall score
	Stadium	Score		Country score	
	Atlanta	4.3			
	Baltimore	3.0			
	Boston	3.6			
	Cincinnati	2.8		5.0	4.3
	Dallas	3.8			
	Denver	4.0			
	Edmonton	2.5			
	Guadalajara	2.3			
	Houston	4.3			
<	Kansas City	2.5			
	Los Angeles	3.8			
	Mexico City	4.0			
	Miami	3.8			
	Monterrey	3.3			
	Montreal	4.4			
	Nashville	3.2			
	New York	3.8			
	Orlando	3.9			
	Philadelphia	4.0			
	San Francisco	3.0			
	Seattle	4.1		1	
	Toronto	4.6		1	
	Washington D.C.	3.2		1	
		Average score	3.6		





- Convenient
- **∨** Reliable
- Minimal Delays
- **✓** Low Congestion
- **Solution** Efficient
- Most Lane Miles per Capita
- New Airport
- **✓** Infrastructure Investment



Transportation Improvements in Kansas City



Transportation Improvements:

- ✓ Buck O'Neil Bridge
- ✓ US-69 Managed Roadway
- ✓ I-70/I-435 Interchange
- Turner Diagonal
- **✓** Johnson County Gateway
- Downtown Bridges
- ✓ I-435 Expansion
- Platte City Interchange
 And more...



Transportation Improvements in Kansas City



KC Streetcar Expansion

- ✓ Popular with Locals and Tourists
- Very High Ridership
- ✓ 10-12 Minute Frequency
- **♥** Expanding to 6.2 mi./10 km
- ✓ Complete by 2025
- Stops are adjacent to Hotels and Fan-Fest Sites
- Major Public Transit Investment

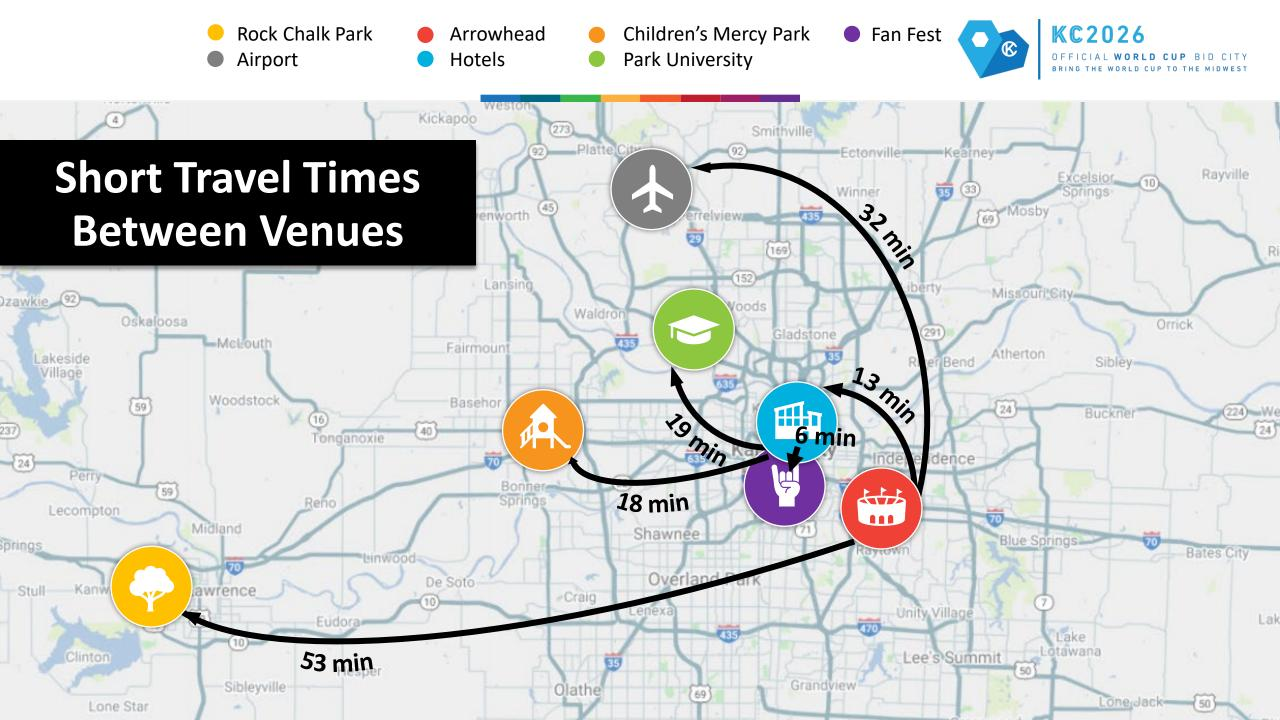


Transportation Improvements in Kansas City



New Kansas City Airport

- ✓ 39 Gates
- ✓ 1 Million sq. ft.
- World-class amenities
- New dining options
- Short flights from either coast
- Competitive fares
- ✓ Newest airport in the US in 2026



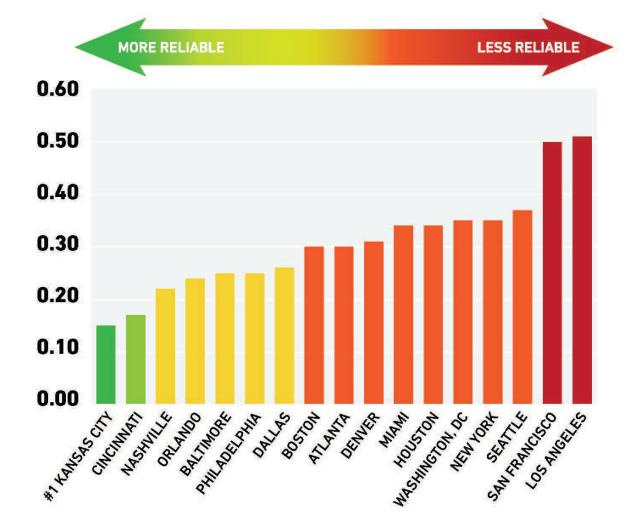




RELIABLE TRANSPORTATION SYSTEM

- Of the 17 Potential Host Cities, Kansas City is #1 in Reliability!
- Less Congestion
- Fewer Unexpected Delays
- Greater On-Time Arrivals

TRANSPORTATION RELIABILITY FACTOR



Source: Texas Transportation Institute 2019 Urban Mobility Study

TRANSPORTATION



RIDEKC STREETCAR

KC STREETCAR

- Free to ride
- High Ridership with Locals and Tourists
- 10-12 Minute Frequency
- Stops are adjacent to Hotels and Fan-Fest Sites

EXPANSION

- Complete by 2025
- Major Public Transit Investment
- Expanding to 6.2 mi./10 km

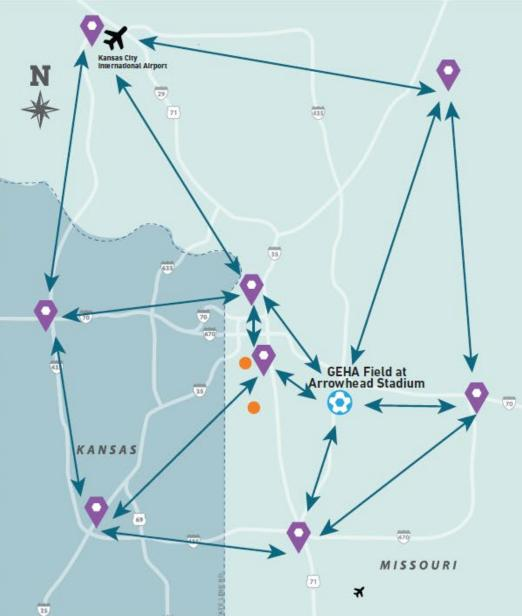




MULTI-MODAL HUBS

• Zero-fare transit









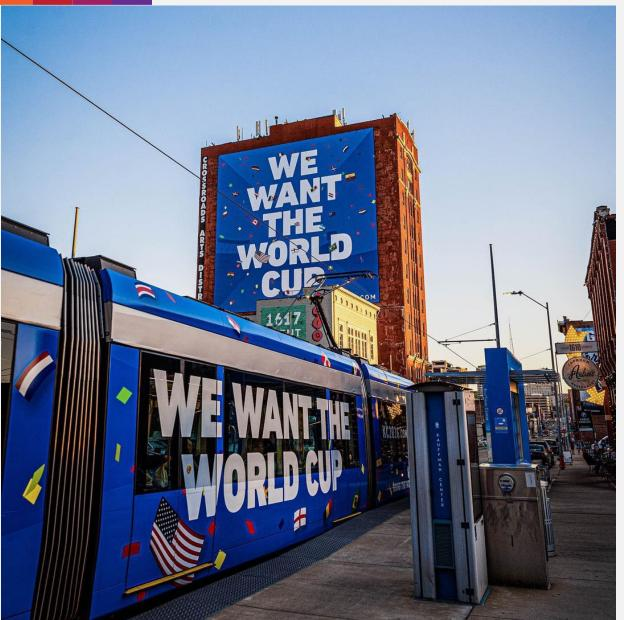
LONG DISTANCE PARK-AND-RIDE FACILITIES

- More than 55 million people within a day's drive
- Multi-Modal Hub
- Arrowhead/MM Hub
- World Cup Shuttle Route
















Time	Activity	Location
10:50 - 11:20AM	Chiefs Training Facility Site Visit	Kansas City Chiefs Training Facility
11:20 - 11:50AM	Travel Chiefs Training Facility -> Lunch in Northland (TBD)	Arrowhead to Lunch in Northland
12:00 - 1:00PM	Lunch	TBD (Near Parkville / Riverside)
1:00 - 1:30P M	Travel Lunch -> Missouri Western University	Mitchell Ave -> SW University Dr. SW University Dr -> Downs Dr. Downs Dr> Behind Indoor Facility
1:30 - 2:30pm	Travel Missouri Western University -> KC NWSL	(Near Argosy Casino) Take 29 to 635
2:30 - 2:45pm	KC NWSL Site Visit	
2:45 - 3:45pm	Travel KC NWSL -> Rock Chalk Park, Lawrence KS	
	Starbackus stop	
3:45 - 4:15pm	Rock Chalk Park Site Visit	
4:15 - 5:00pm	Travel Rock Chalk Park -> CMNPC	Rock Chalk Park University of Kansas
5:00 - 5:45pm	CMNPC Site Visit	
6:00 - 7:00pm	CMNPC FIFA Site Visit / Reception +Dinner	


















































































GEHA FIELD AT ARROWHEAD STADIUM

2026 FIFA World Cup™ Configuration






GEHA FIELD AT ARROWHEAD STADIUM

2026 FIFA World Cup™ Configuration


GEHA FIELD AT ARROWHEAD STADIUM







COMING SOON TO KC: 2023 NFL DRAFT April 27-29



IN THE HEART OF IT ALL UNITING A REGION

